### **Con Edison Demand Response Programs Commercial System Relief Program (21 Hour Notification Program)**

#### **Event Call Windows for 2021**

Customers participating in CSRP will be asked to reduce their energy use for a period of four hours. Advisory notice of a CSRP event will be provided 21 hours in advance and confirmed or canceled at least two hours before the start time of an event. Customers will be called to participate during their network's peaking time. Table 1 lists Con Edison networks by demand response event call window. Table 2 lists the same information by borough. The network call windows remain unchanged from 2020.

Network boundaries are typically different from neighborhood borders. For example, the Richmond Hill network includes parts of Brooklyn and Queens. Current Aggregators and Direct Enroll customers should use the Network Lookup tool in the DR Portal. If you have further questions, email Con Edison's Demand Response team at demandresponse@coned.com.

**Table 1: Networks by Event Call Window** 

11:00 AM - 3:00 PM		4:00 PM - 8:00 PM	7:00 PM - 11:00 PM
BATTERY PARK CITY	BAY RIDGE	BUCHANAN	BRIGHTON BEACH
BEEKMAN	BOROUGH HALL	COOPER SQUARE	CENTRAL BRONX
BORDEN	CANAL	FLUSHING	CENTRAL PARK
BOWLING GREEN	CEDAR ST.	FOX HILLS	CROWN HEIGHTS
CORTLANDT	CHELSEA	FRESH KILLS	FLATBUSH
FREEDOM	CITY HALL	GRANITE HILL	FORDHAM
FULTON	COLUMBUS CIRCLE	MOHANSIC	HARLEM
GRAND CENTRAL	ELMSFORD #2	NORTHEAST BRONX	JACKSON HEIGHTS
GREELEY SQUARE	EMPIRE	OCEAN PARKWAY	JAMAICA
HUNTER	FASHION	OSSINING WEST	MASPETH
KIPS BAY	GRASSLANDS	RIVERDALE	PROSPECT PARK
MIDTOWN WEST	GREENWICH	ROCKVIEW	RANDALL'S ISLAND
PARK PLACE	HARRISON	SUNNYSIDE	REGO PARK
PENNSYLVANIA	HERALD SQUARE	TRIBORO	RICHMOND HILL
PLAZA	HUDSON	WAINWRIGHT	RIDGEWOOD
ROCKEFELLER CENTER	LENOX HILL	WEST BRONX	SHEEPSHEAD BAY
SUTTON	LINCOLN SQUARE	WILLIAMSBURG	SOUTHEAST BRONX
TIMES SQUARE	LONG ISLAND CITY	WILLOWBROOK	WASHINGTON HEIGHTS
TURTLE BAY	MADISON SQUARE	WOODROW	WASHINGTON ST.
	MILLWOOD WEST	YORKVILLE	
	PARK SLOPE		
	PLEASANTVILLE		
	ROOSEVELT		
	SHERIDAN SQUARE		
	WHITE PLAINS		



### **Commercial System Relief Program (21 Hour Notification Program) Event Call Windows for 2021**

**Table 2: Network Event Call Windows by Borough** 

Borough	Network	Event Call Window
Bronx	CENTRAL BRONX	7:00 PM – 11:00 PM
Bronx	FORDHAM	7:00 PM – 11:00 PM
Bronx	NORTHEAST BRONX	4:00 PM – 8:00 PM
Bronx	RIVERDALE	4:00 PM – 8:00 PM
Bronx	SOUTHEAST BRONX	7:00 PM – 11:00 PM
Bronx	WEST BRONX	4:00 PM - 8:00 PM
Brooklyn	BAY RIDGE	2:00 PM – 6:00 PM
Brooklyn	BOROUGH HALL	2:00 PM – 6:00 PM
Brooklyn	BRIGHTON BEACH	7:00 PM – 11:00 PM
Brooklyn	CROWN HEIGHTS	7:00 PM – 11:00 PM
Brooklyn	FLATBUSH	7:00 PM – 11:00 PM
Brooklyn	OCEAN PARKWAY	4:00 PM - 8:00 PM
Brooklyn	PARK SLOPE	2:00 PM - 6:00 PM
Brooklyn	PROSPECT PARK	7:00 PM – 11:00 PM
Brooklyn	RIDGEWOOD	7:00 PM – 11:00 PM
Brooklyn	SHEEPSHEAD BAY	7:00 PM – 11:00 PM
Brooklyn	WILLIAMSBURG	4:00 PM - 8:00 PM
Brooklyn/Queens	RICHMOND HILL	7:00 PM – 11:00 PM
Manhattan	BATTERY PARK CITY	11:00 AM – 3:00 PM
Manhattan	BEEKMAN	11:00 AM – 3:00 PM
Manhattan	BOWLING GREEN	11:00 AM – 3:00 PM
Manhattan	CANAL	2:00 PM – 6:00 PM
Manhattan	CENTRAL PARK	7:00 PM – 11:00 PM
Manhattan	CHELSEA	2:00 PM – 6:00 PM
Manhattan	CITY HALL	2:00 PM - 6:00 PM
Manhattan	COLUMBUS CIRCLE	2:00 PM – 6:00 PM
Manhattan	COOPER SQUARE	4:00 PM - 8:00 PM
Manhattan	CORTLANDT	11:00 AM – 3:00 PM
Manhattan	EMPIRE	2:00 PM – 6:00 PM
Manhattan	FASHION	2:00 PM – 6:00 PM
Manhattan	FREEDOM	11:00 AM – 3:00 PM
Manhattan	FULTON	11:00 AM – 3:00 PM
Manhattan	GRAND CENTRAL	11:00 AM – 3:00 PM
Manhattan	GREELEY SQUARE	11:00 AM – 3:00 PM
Manhattan	GREENWICH	2:00 PM - 6:00 PM
Manhattan	HARLEM	7:00 PM – 11:00 PM
Manhattan	HERALD SQUARE	2:00 PM - 6:00 PM
Manhattan	HUDSON	2:00 PM - 6:00 PM
Manhattan	HUNTER	11:00 AM – 3:00 PM
Manhattan	KIPS BAY	11:00 AM – 3:00 PM
Manhattan	LENOX HILL	2:00 PM - 6:00 PM



### **Commercial System Relief Program (21 Hour Notification Program) Event Call Windows for 2021**

**Table 2: Network Event Call Windows by Borough (continued)** 

Borough	Network	Event Call Window
Manhattan	LINCOLN SQUARE	2:00 PM – 6:00 PM
Manhattan	MADISON SQUARE	2:00 PM – 6:00 PM
Manhattan	MIDTOWN WEST	11:00 AM – 3:00 PM
Manhattan	PARK PLACE	11:00 AM - 3:00 PM
Manhattan	PENNSYLVANIA	11:00 AM - 3:00 PM
Manhattan	PLAZA	11:00 AM – 3:00 PM
Manhattan	RANDALL'S ISLAND	7:00 PM – 11:00 PM
Manhattan	ROCKEFELLER CENTER	11:00 AM – 3:00 PM
Manhattan	ROOSEVELT	2:00 PM - 6:00 PM
Manhattan	SHERIDAN SQUARE	2:00 PM – 6:00 PM
Manhattan	SUTTON	11:00 AM – 3:00 PM
Manhattan	TIMES SQUARE	11:00 AM – 3:00 PM
Manhattan	TRIBORO	4:00 PM – 8:00 PM
Manhattan	TURTLE BAY	11:00 AM – 3:00 PM
Manhattan	WASHINGTON HEIGHTS	7:00 PM – 11:00 PM
Manhattan	YORKVILLE	4:00 PM – 8:00 PM
Queens	BORDEN	11:00 AM – 3:00 PM
Queens	FLUSHING	4:00 PM – 8:00 PM
Queens	JACKSON HEIGHTS	7:00 PM – 11:00 PM
Queens	JAMAICA	7:00 PM – 11:00 PM
Queens	LONG ISLAND CITY	2:00 PM – 6:00 PM
Queens	MASPETH	7:00 PM – 11:00 PM
Queens	REGO PARK	7:00 PM – 11:00 PM
Queens	SUNNYSIDE	4:00 PM – 8:00 PM
Staten Island	FOX HILLS	4:00 PM – 8:00 PM
Staten Island	FRESH KILLS	4:00 PM – 8:00 PM
Staten Island	WAINWRIGHT	4:00 PM - 8:00 PM
Staten Island	WILLOWBROOK	4:00 PM - 8:00 PM
Staten Island	WOODROW	4:00 PM - 8:00 PM
Westchester	BUCHANAN	4:00 PM - 8:00 PM
Westchester	CEDAR ST.	2:00 PM - 6:00 PM
Westchester	ELMSFORD #2	2:00 PM - 6:00 PM
Westchester	GRANITE HILL	4:00 PM - 8:00 PM
Westchester	GRASSLANDS	2:00 PM – 6:00 PM
Westchester	HARRISON	2:00 PM - 6:00 PM
Westchester	MILLWOOD WEST	2:00 PM – 6:00 PM
Westchester	MOHANSIC	4:00 PM – 8:00 PM
Westchester	OSSINING WEST	4:00 PM – 8:00 PM
Westchester	PLEASANTVILLE	2:00 PM – 6:00 PM
Westchester	ROCKVIEW	4:00 PM – 8:00 PM
Westchester	WASHINGTON ST.	7:00 PM – 11:00 PM
Westchester	WHITE PLAINS	2:00 PM – 6:00 PM



## **Bronx Map**



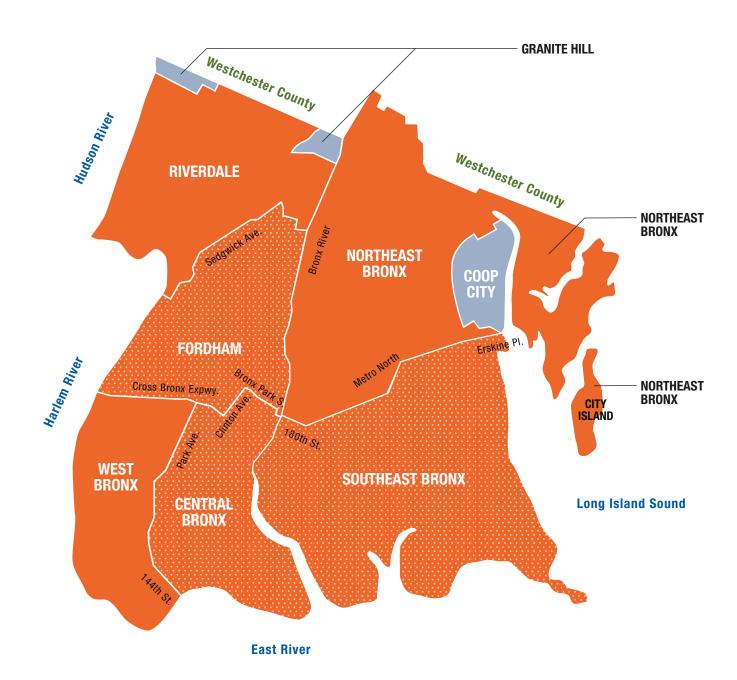


11 A.M. - 3 P.M.

2 P.M. - 6 P.M.

4 P.M. - 8 P.M.

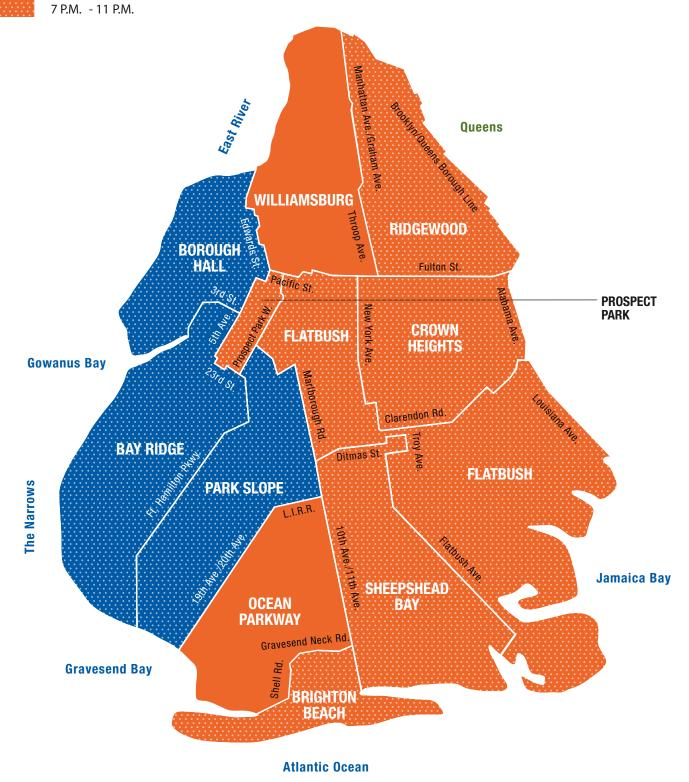
7 P.M. - 11 P.M.



## **Brooklyn Map**







# Manhattan (North) Map

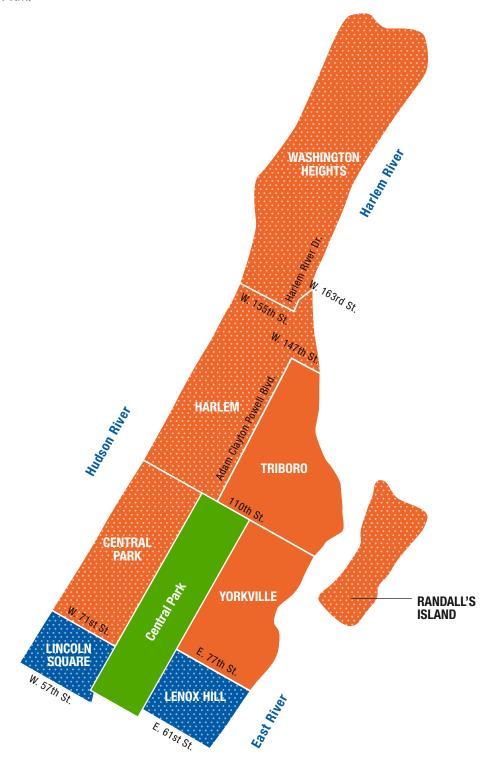




11 A.M. - 3 P.M.

4 P.M. - 8 P.M.

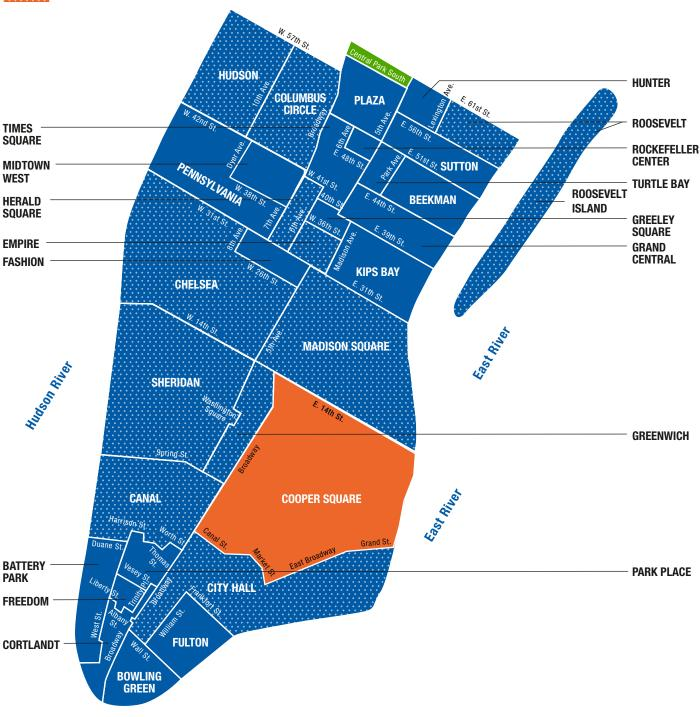
7 P.M. - 11 P.M.



## Manhattan (South) Map





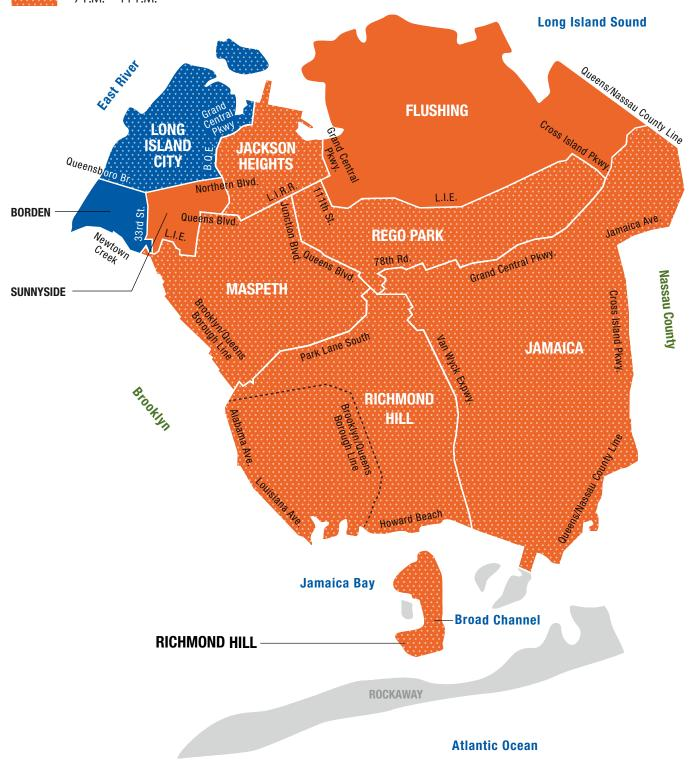


**New York Harbor** 

## **Queens Map**







# **Staten Island Map**



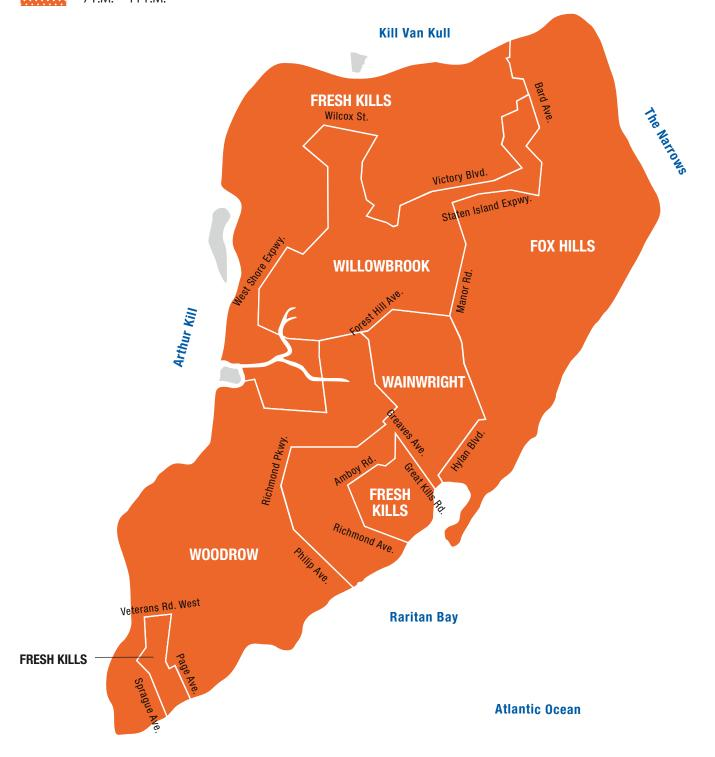


11 A.M. - 3 P.M.

2 P.M. - 6 P.M.

4 P.M. - 8 P.M.

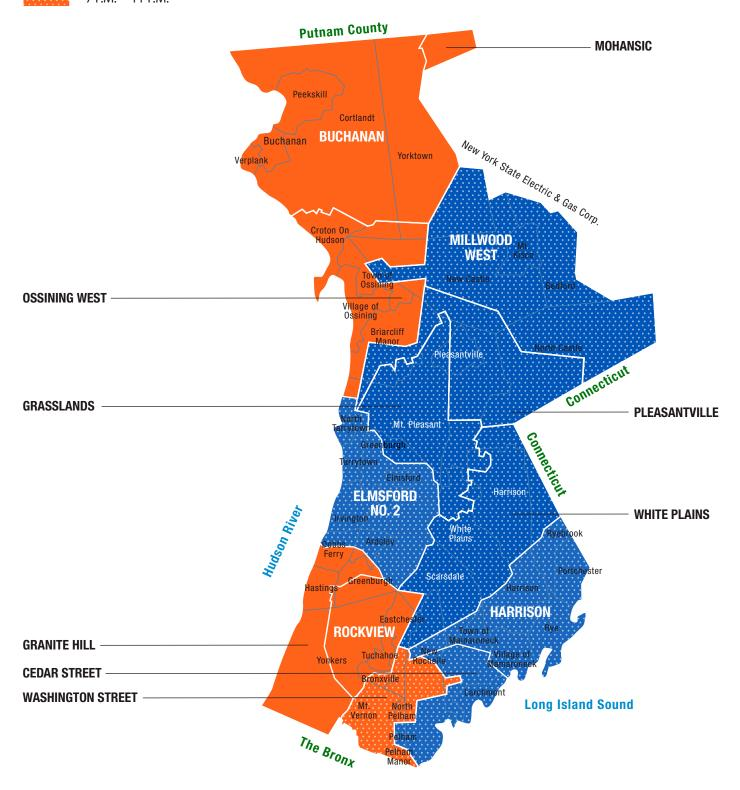
7 P.M. - 11 P.M.



## **Westchester Map**







### **Con Edison Demand Response Programs** Distribution Load Relief Program (2 Hour or Less Notification Program)

#### **List of Tier 2 Networks for 2021**

Customers participating in DLRP will be asked to reduce their energy use when there is a contingency affecting their specific area of Con Edison's electric system. Notice will be provided two hours or less before the demand response event start time. Electrical networks are separated into two tiers - Tier 1 and 2. Tier 2 networks are considered a higher priority for demand response and are paid at a higher incentive rate than the accounts in Tier 1 networks.

Any network not listed as Tier 2 is categorized as Tier 1.

For the 2021 DR season, one new network will now be categorized as a Tier 2 network (Ocean Parkway). One network will revert back to Tier 1 classification (Central Bronx). These changes were made in accordance to the revised evaluation criteria, as ordered by the PSC as part of filing 17-E-0741, to align the Tier 2 networks with those in most need of contingency load relief.

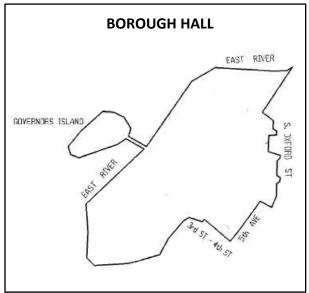
Network boundaries are typically different from neighborhood borders. For example, the Richmond Hill network includes parts of Brooklyn and Queens. Current Aggregators and Direct Enroll customers should use the Network Lookup tool in the DR Portal. If you have further questions, email Con Edison's Demand Response team at demandresponse@coned.com.

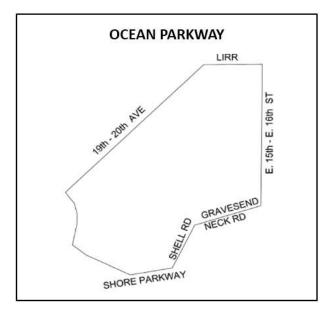
2021 DLRP Tier 2 Networks				
Borough Hall				
Fordham				
Northeast Bronx				
Ocean Parkway				
Ridgewood				
Sheridan Square				
Southeast Bronx				
West Bronx				
Williamsburg				
Yorkville				

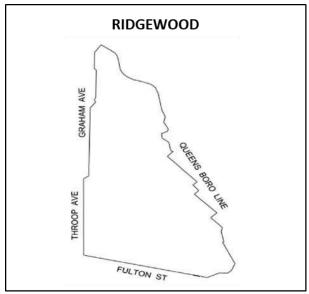


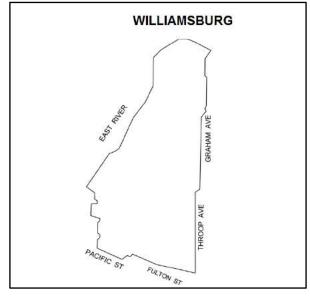
## Distribution Load Relief Program (2 Hour or Less Notification Program) Maps of Tier 2 Networks for 2021

#### **Brooklyn Networks**



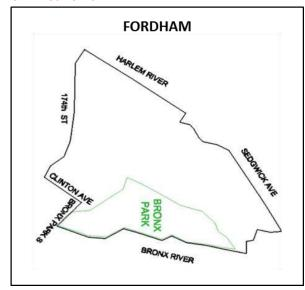


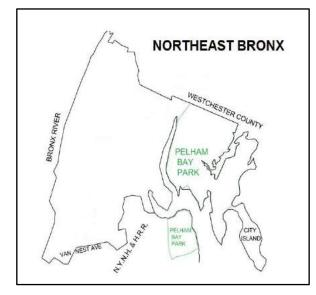


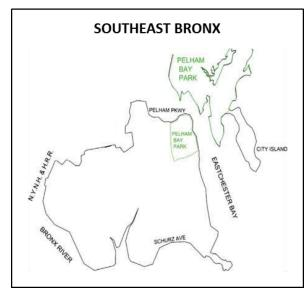


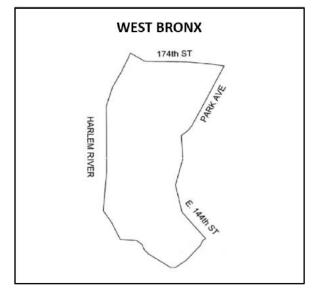
## **Distribution Load Relief Program (2 Hour or Less Notification Program)** Maps of Tier 2 Networks for 2021

#### **Bronx Networks**









## **Distribution Load Relief Program (2 Hour or Less Notification Program)** Maps of Tier 2 Networks for 2021

#### **Manhattan Networks**

